Planning Committee 7 May 2024



22/01970/F









East Elevation 1:100

South Elevation & Section B-B 1:100



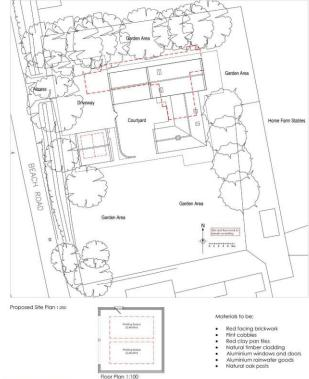
South Elevation 1:100



North Elevation & Section A-A 1:100

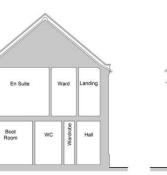
Ward Landing

Hall



Slide No.3





Borough Council of King's Lynn & West Norfolk

Section C-C1:50

Section D-D1:50

En Suite

Boot

Room

WC

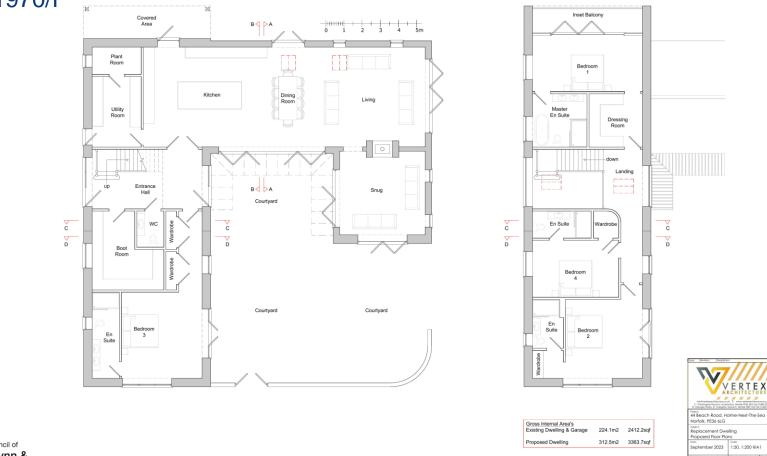
West Elevation

East Elevation

North Elevation 1:100

South Elevation

22/01970/F



Slide No.4

22033

02

G

















Slide

No.9









Slide

No.11







Speaker Wendy Norman



22/01970/F

Slide No.14





The houses designed by Shirley Harrison for Charles Bennion and his family make a major contribution to the Conservation Area



22/01970/F





It is impossible to imagine that this amount of development will not damage either the street scene or the Conservation Area

23/01571/F



STRA

As Shown@A2

693-01

Copyright of this drawing is retained by Strata Architecture. All dimensions must be checked on site by the Contractor.

SS

21/06/23

JL

Planning



Slide No.17





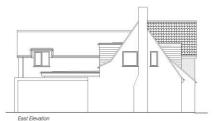




First Floor Plan 1:100



North Elevation 1:100



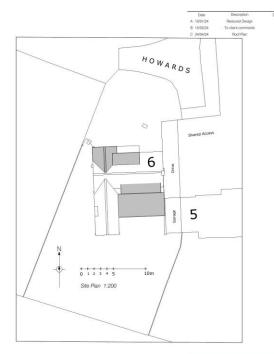
Borough Council of King's Lynn & West Norfolk

T

South Elevation



West Elevation





Slide No.18

STRAT Unit 12, Drove Orchards, Thornham Road, Holme-next-the-Sea, Norfolk, PE36 6LS Tel: 01328 738239 Web: www.stratearchitecture.com 6 Howards Close Old Hunstanton PE36 6HR Extesnion & Alterations Plans & Elevations

Proposed Scale(s) As Shown@A2 09/01/23 JL 1

Drawing issued for: Planning

Title

Drawn:

Drwg No. 693-02 С Copyright of this drawing is retained by Strata Architecture. All dimensions must be checked on site by the Contractor.







Existing side and front elevations, trees in background subject of TPO







View of Junction on approach from Old Hunstanton Road



Edge of Conservation Area, east along Old Hunstanton Road

23/01571/F



Speaker Nick Torry



6, Howards Close, Old Hunstanton.

Here, left to right, are: Nos. 3, 5 & 6, Howards Close.

23/01571/F



This is the proposed 2 storey and first floor extension for No. 6, Howards Close.



Here, left to right are Nos.4 & 2, Howards Close



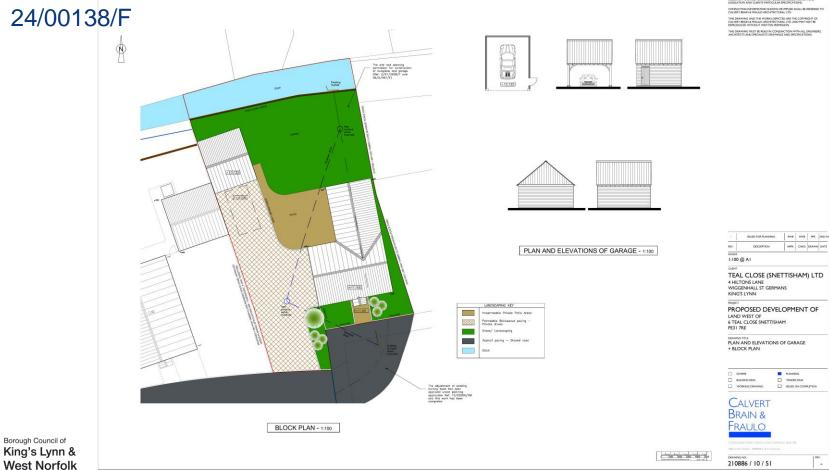


Nick Torry

24/00138/F







ALL MATERIALS, CONSTRUCTION AND DETAILS SHOWN OR IMPLIED BY THIS DRAWING MUST COMPLY WITH CURRENT BRITISH STANDARDS, CODES OF PRACTICE, PLANNING / MUEDING REGULATIONS, H & BE LEGISLATION AND CLIDYTS NATICULAR SPECIFICATIONS.

Slide No.31

ALL DIMENSIONS ARE IN YOU UNLESS NOTED OTHERWISE

ALL DIMENSIONS, DETAILS, COMPONENTS AND ASSEMBLES SHALL BE VERIFIED BY THE CONTRACTOR PROR TO CONSTRUCTION, MANUFACTURE OR SUPPLY.

NOTES















Slide

No.36











24/00138/F





Borough Council of King's Lynn & West Norfolk













No.46





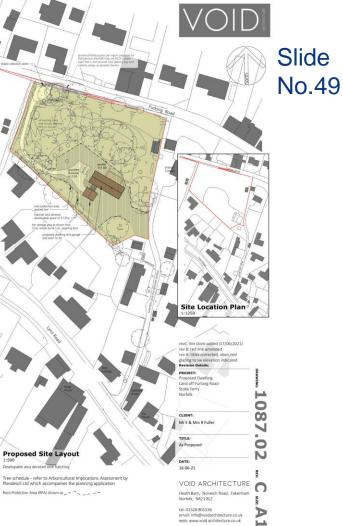




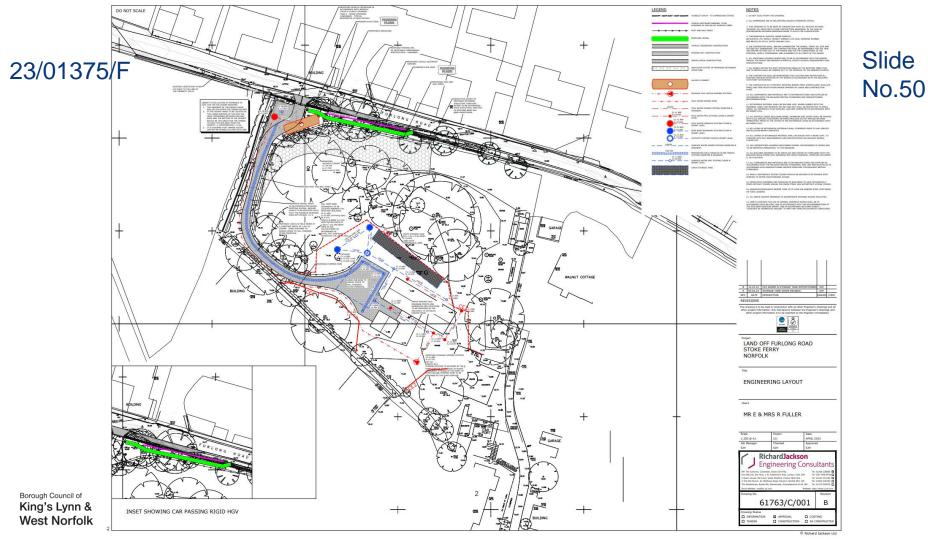
section AA

CIAT





Borough Council of King's Lynn & West Norfolk





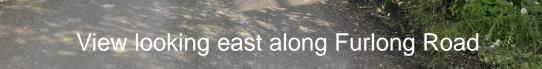


No.51









Slide

No.53







Site access on Furlong Road







23/01375/F





Speaker Trudy Mann







Borough Council of King's Lynn & West Norfolk



No.61

23/01375/F

Borough Council of King's Lynn & West Norfolk













No.65

23/01375/F


























No.71

23/01375/F





Borough Council of King's Lynn & West Norfolk

23/01375/F



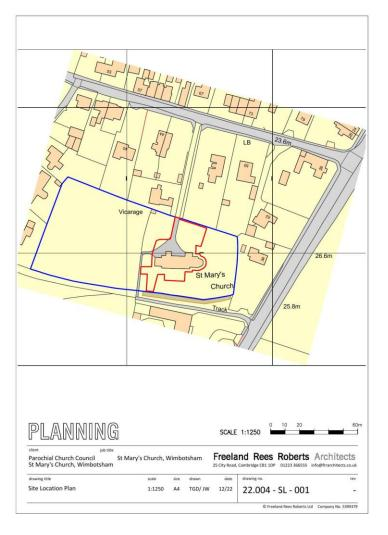








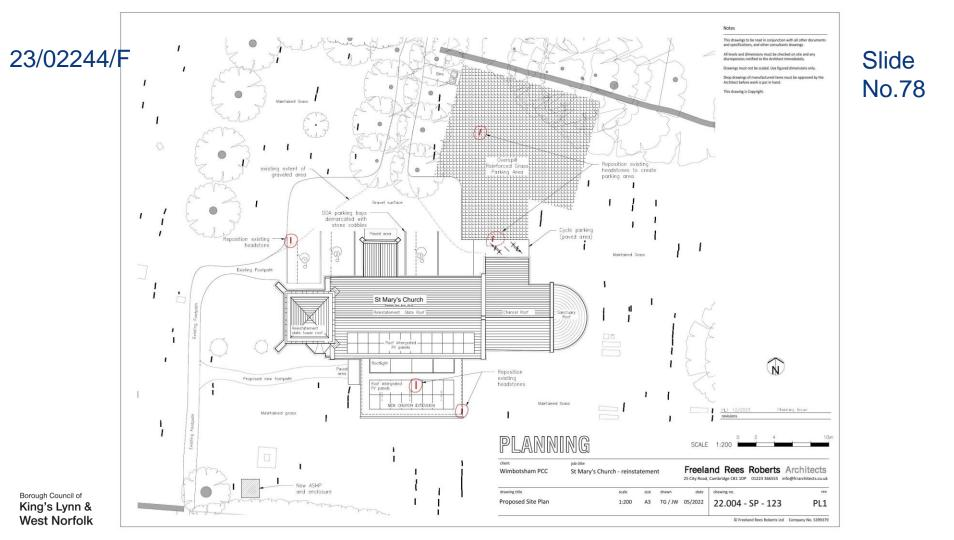


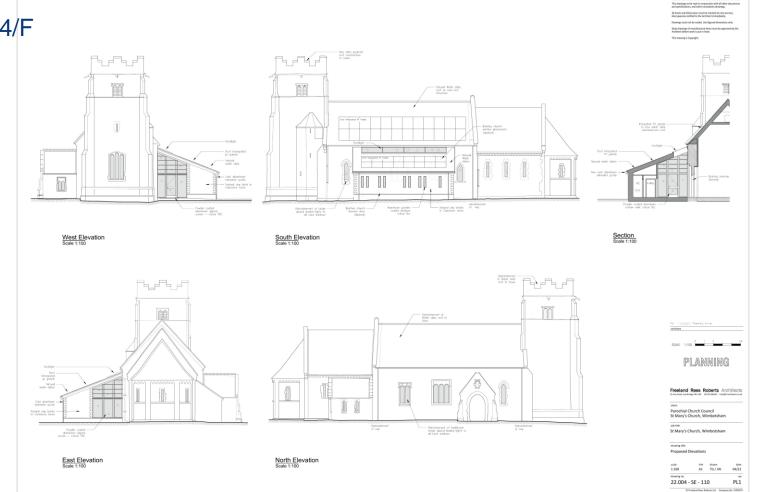






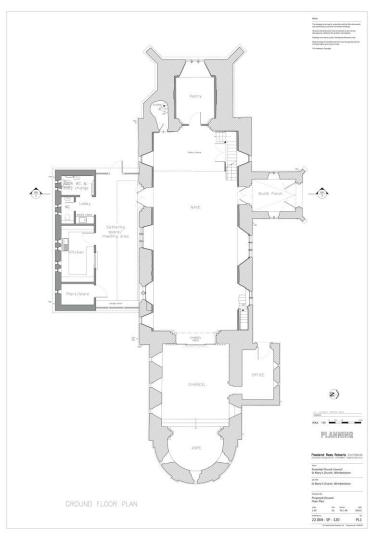






Slide No.79

Notes








North Side of Church from Sanctuary Side



East Side of Church







South Side of Church from Sanctuary Side.



West Side of Church

PLANNING

dient	job title						
Parochial Church Council St Mary's Church, Wimbe	St Mary's Church, Wimbotsham		25 City Road, Cambridge CB1 1DP 01223 366555 info@ftrarchitects.co.uk				
drawing title		scale	size	drawn	date	drawing no.	rev
Church Images - Exterior		1:100	A3	JW / TDG	12/22	22.004 - PS - 003	1 -

revisions

Notes

This drawings to be read in conjunction with all other documents and specifications, and other consultants drawings.

All levels and dimensions must be checked on site and any discrepancies notified to the Architect immediately.

Drawings must not be scaled. Use figured dimensions only.

Shop drawings of manufactured items must be approved by the Architect before work is put in hand. This drawing is Copyright. Slide No.81

North Side of Church



Looking Towards the Tower from Nave



Looking at Chancel Wall from Nave



Nave Sanctuary with Smoke Damage



Looking West in the Nave

PLANNING

wing no. rev
2.004 - PS - 002 -

Slide No.82

This drawings to be read in conjunction with all other documents and specifications, and other consultants drawings.

All levels and dimensions must be checked on site and any discrepancies notified to the Architect immediately. Drawings must not be scaled. Use figured dimensions only. Shop drawings of manufactured items must be approved by the Architect before work is put in mand.

This drawing is Copyright.

revisions

Entrance View from Access Road



Borough Council of King's Lynn & West Norfolk

© Freeland Rees Roberts Ltd Company No. 5399379





Borough Council of King's Lynn & West Norfolk Slide No.84

© Freeland Rees Roberts Ltd Company No. 5399379

Slide

No.85

<image/>	<image/> <text><text><text><text><text></text></text></text></text></text>
	PLANNING
	client job tilde Wimbotsham PCC St Mary's Church - reinstatement Freeland Rees Roberts Architects 25 City Road, Cambridge CB11DP 01223 366535 info@#frarchitects.co.uk

















No.90





No.91











No.93















No.97







No.98









End of Presentation

