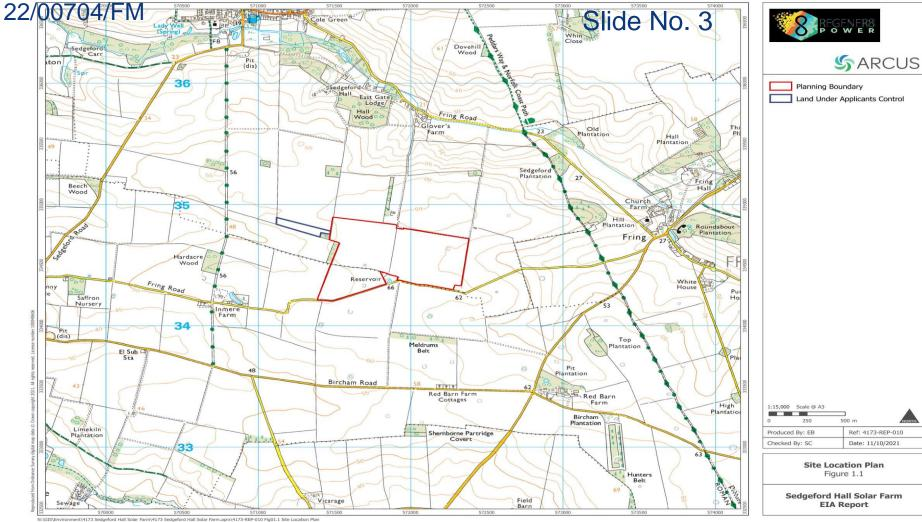
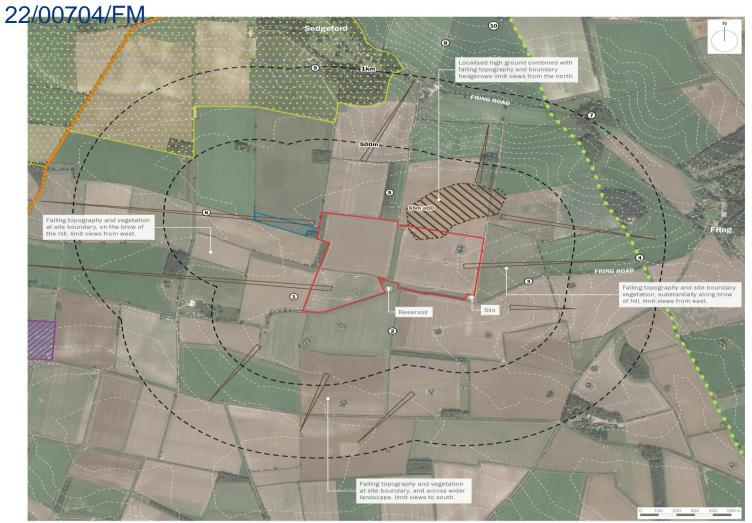
# Planning Committee 3 October 2022











### Slide No. 4

Land Under Applicants Control

Range Rings (at 500m intervals)

Contours (at 5m intervals)

Local high point (over 65m aOD) limits views from north

Land falling away from site

Peddar's Way and Norfolk Coast Path National Trail

◆◆◆◆◆◆◆◆ National Cycle Route

Norfolk Coast Area of Outstanding Natural Beauty (AONB)

Cumulative Sites Existing: Snettisham Solar Farm

LCA J2: 'Bircham' - primary host LCA

(1) "gently undulating arable farmland"

2 " relatively large (predominantly arable) fields, with field boundaries demarcated by hedgerows with mature hedgerow trees. The hedgerows are gappy and denuded in places or have been replaced by post and wire fences."

(3) "Roads .. are generally narrow single-tracked rural Roads" lined by hedges.

(4) "The Peddar's Way and Norfolk Coast Path ... provide access to the area."

(5) "coniferous, deciduous and mixed woodland blocks often punctuate the skyline."

(6) "There is a relatively strong sense of tranquillity throughout the area, and generally open views across the arable farmland. contribute to a sense of openness."

LCA I5: 'Sedgeford' - secondary host LCA

(7) "It is characterised by steep valley sides surrounding the valley of Heacham River leading up to flat plateaux with large arable fields."

(8) "large arable fields with low flailed or trimmed ... hedgerows ... also lost or gappy in places."

(9) "A ribbon of mixed woodland lines the Heacham River as it passes south of Sedgeford. The rest of the woodland is concentrated around the edge of Fring with small areas scattered through the fields.

(1) "views within the area are open and panoramic framed by the topography of the land" except within the steep valley of the Heacham River that characterises the area.

client

**Regener8** Power Ltd

project title

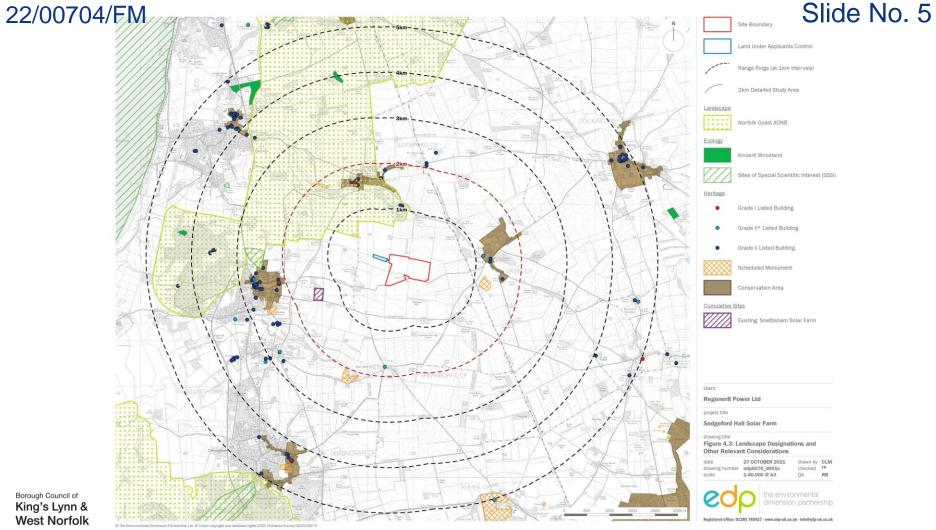
Sedgeford Hall Solar Farm

drawing title

Figure 4.2: Site Character and Context

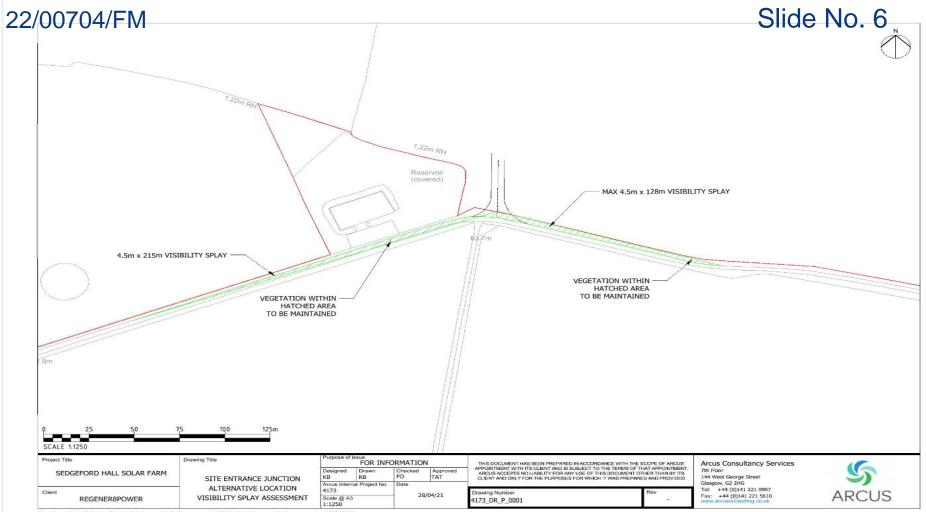
date	27 OCTOBER 2021	drawn by	GY
drawing number	edp6676_d011b	checked	TR
scale	1:12,500 @ A3	QA	RB

Registered office: 01285 740427 - www.edp-uk.co.uk - info@edp-uk.co.uk

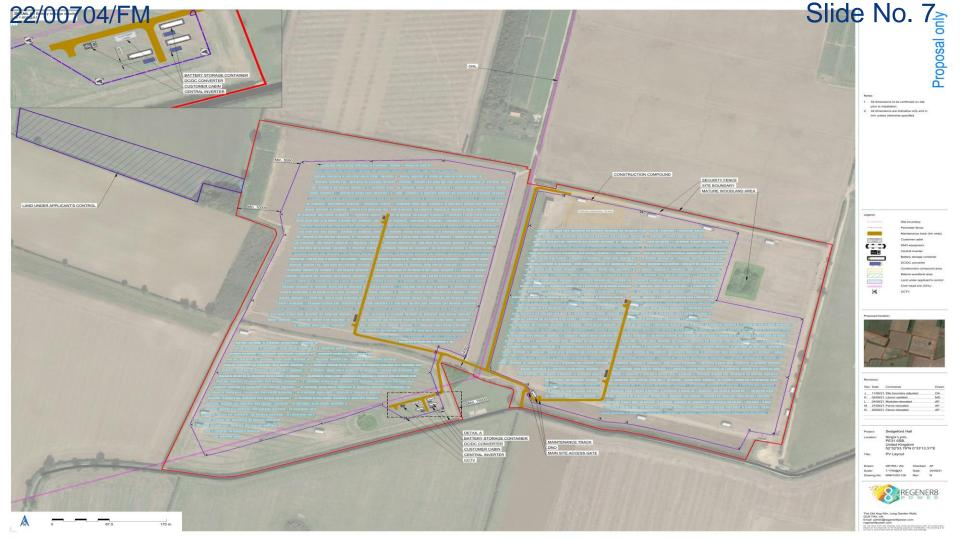



Borough Council of King's Lynn & West Norfolk

Registered office: 01285 740427 - www.edp-uk.co.uk - info@edp-uk.co.uk



Reproduced from Ordnance Survey digital map data @ Crown copyright 2020. All rights reserved. License number 100048606











vironmental sion partnership	Registered office: 01285 740427 www.edp-uk.co.uk info@edp-uk.co.uk

 
 cale
 28 OCTOBER 2021

 scale
 Refer to scale bar @ A3
 drawing humber drawin by checked
 MMm

 QA
 JTF
 client Regenerß Power Ltd project title Sedgeford Hall Solar Farm

project title Sedgeford Hall Solar Farm drawing title Figure 4.8 Landscape Strategy Boundary Sections

10m

#### Slide No. 9






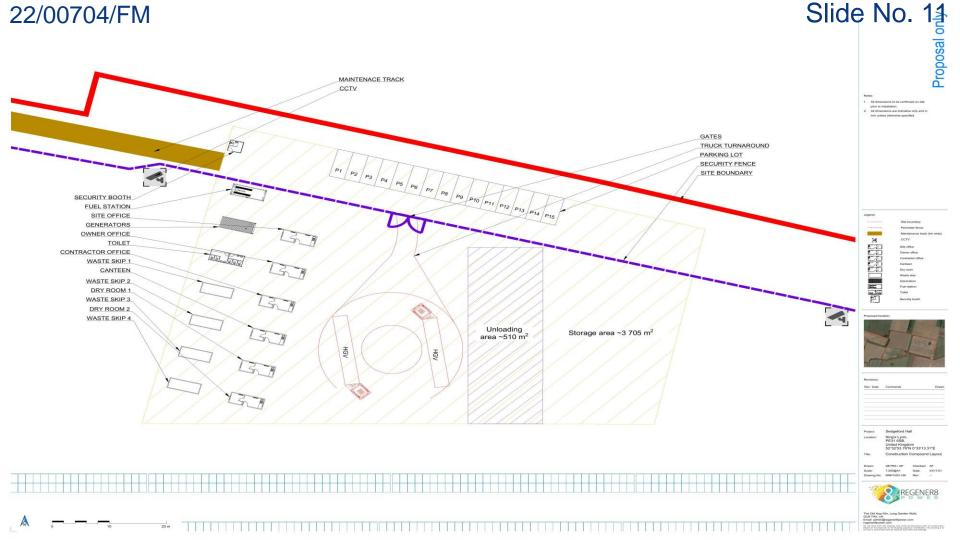
the environmental dimension partnership	Registered office: 01285 740427 www.edp-uk.co.uk info@edp-uk.co.uk	* Landscape sections based on PV Layout RNR1003-100 Rev.N and Landscape Strategy (edg6676.d020)	scale	Refer to scale bar @ A3	date drawing number drawn by checked GA	28 OCTOBER 2021 edp6676_d021b MMm TR JTF	project title	Regener8 Power Ltd Sedgeford Hall Solar Farm Figure 4.8 Landscape Strategy Boundary Sections
		Landscape Strategy (edp6676_d020)			QA	JTF	drawing title	Figure 4.8 Landscape Strategy Boundary Sections

#### Slide No. 10





the environmental	Registered office: 01285 740427				date	28 OCTOBER 2021 edp6676 d021b	client	Regener8 Power Ltd
dimension partnership	www.edp-uk.co.uk infoSedp-uk.co.uk	* Landscape sections based on PV Layout RNR1003-100 Rev.N and	scale	Refer to scale bar @ A3	drawn by	MMm	project title	Sedgeford Hall Solar Farm
		Landscape Strategy (edp6676_d020)			QA	JTF	drawing title	Figure 4.8 Landscape Strategy Boundary Sections



All dimensions are indicat unless otherwise specified

> Sedgeford Hall King's Lynn, PE31 65B, United Kingdom 62°52'53.79"N 0°33'13.31"E

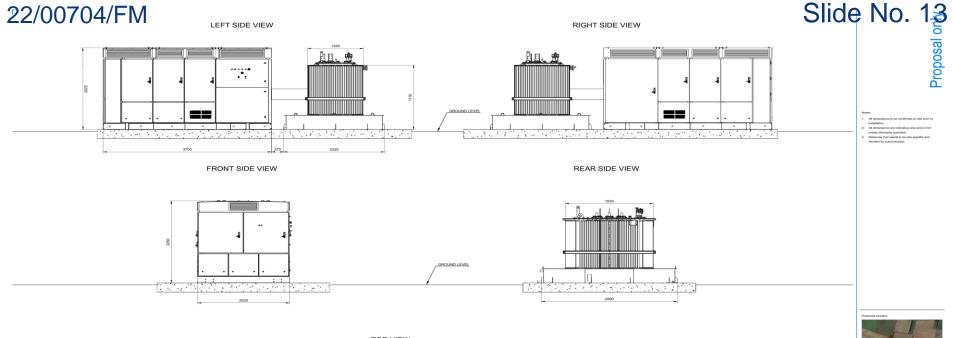
PV Array Det

REGENER8

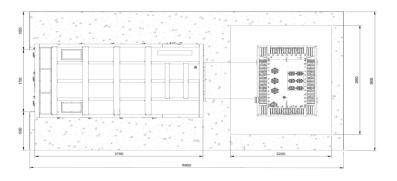
1:25@A1



A 01/02/22 Frame mi Location Scale 2.5 m



TOP VIEW



2.5 m





Revisions: Rev Date

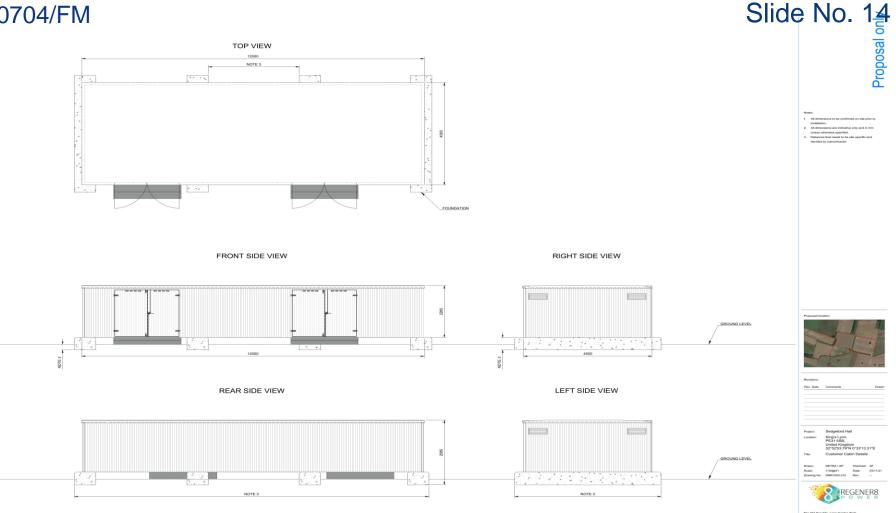
 Drawn:
 DETRA / AP
 Checked:
 AF

 Scale:
 125(gA1
 Date:
 08/11/21

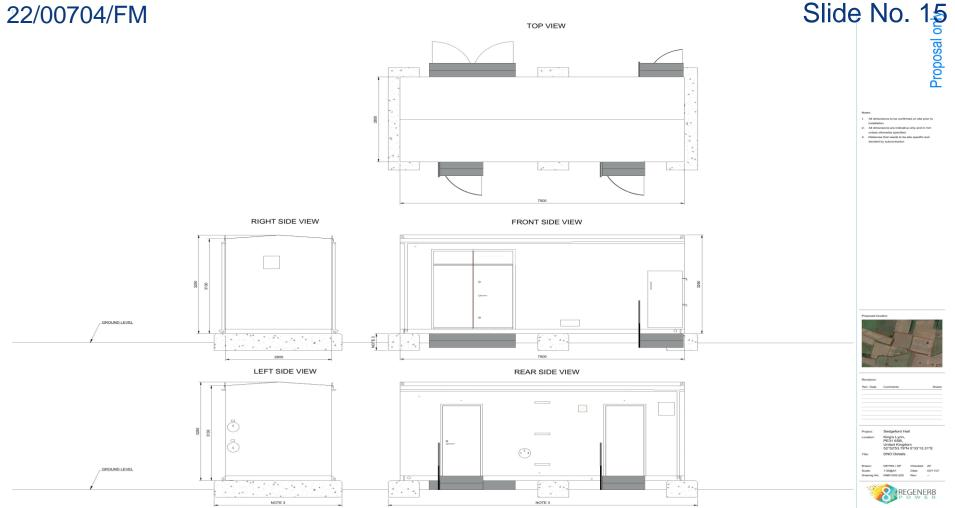
 Drawing No:
 RNR1003-202
 Rev:



he Old Hop Klin, Long Garden Walk, U9 7HX, UK mall admini@regunar8power.com gener8power.com not use hen the tweet.com



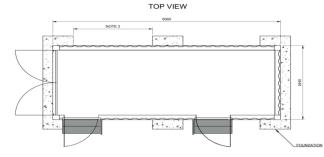
4 m



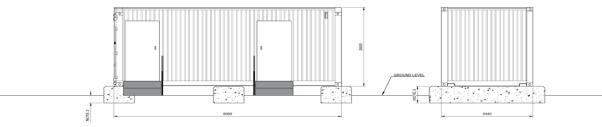
nerfloower.com

Drawn

3 m



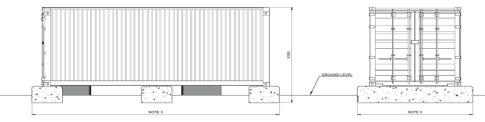
FRONT SIDE VIEW



REAR SIDE VIEW

LEFT SIDE VIEW

RIGHT SIDE VIEW



#### Slide No. 16 1. All dime era to be confirmed on aite prior to instaliation 2. All dimensions are indicative only and in mm unless otherwise specified. 3. Distances that needs to be site specific and decided by subcontractor.





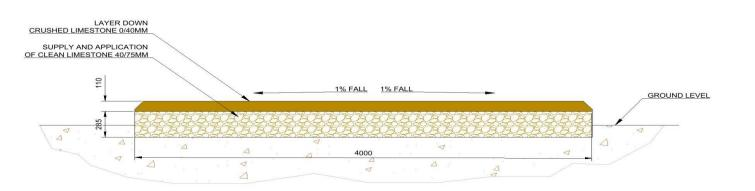
Revision

Rev Date

Scale 1:30@A1 Date: 02/090 RNR1003-229 Rev: Drawing No:



marfloower.com





Proposed location:



#### Revisions:

Rev Date	Comments		Drawn
Project:	Sedgeford Ha	all	
Location:	King's Lynn,		
	PE31 6SB,		
	United Kingd 52°52'53.79"		31"E
Title:	Access Track	Section D	etails
Drawn:	DETRA / AP	Checked:	AF
Scale:	1:20@A3	Date:	03/11/21
Drawing No:	RNR1003-230	Rev:	



The Old Hop Klin, Long Garden Walk, GU9 7HX, UK Email: admin@regener8power.com regener8power.com De ant scale from this dreaming, Sick verify all dimensions prior to construction. The scale regeneration with all dreaming documents and drawings.

0 1 2 m



Proposed location:

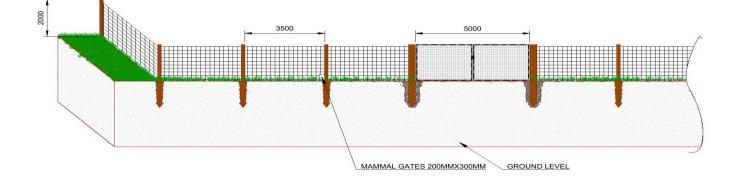


Rev Date	Comments	Drawn
Project:	Sedgeford Hall	

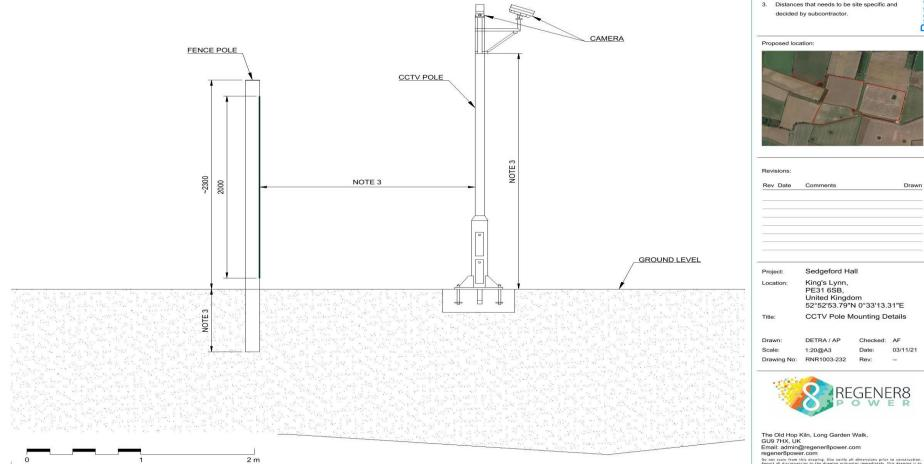
Sedgeford Hall								
King's Lynn, PE31 6SB, United Kingdom 52°52'53.79"N 0°33'13.31"E								
Fence & Gate	e Section E	Details						
DETRA / AP	Checked:	AF						
1:100@A3	Date:	03/11/21						
RNR1003-231	Rev:	-						
	King's Lynn, PE31 6SB, United Kingd 52°52'53.79"I Fence & Gate DETRA / AP 1:100@A3	King's Lynn, PE31 6SB, United Kingdom 52°52'53.79"N 0°33'13. Fence & Gate Section D DETRA/AP Checked: 1:100@A3 Date:						



The Old Hop Klin, Long Garden Walk, GU9 7HX, UK Email: admin@regener8power.com regener8power.com De net scale from this drawing. Site verify ad dimensions prior to construction. De the scale from this drawing, Site verify ad dimensions prior to construction. The state information with all recent documents and drawing.







Do not scale from this drawing. Site verify all dimensions prior to construction. Report all discrepancies to the drawing originator immediately. This drawing is to be read in conjunction with all relevant documents and drawings.

Slide No.

1. All dimensions to be confirmed on site prior to

2. All dimensions are indicative only and in mm unless otherwise specified.


Notes:

installation.

19

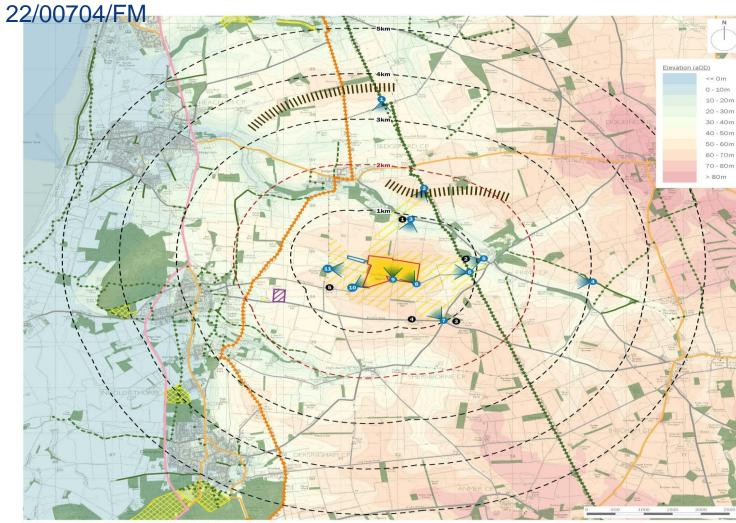
**Proposal** (

#### Slide No. 20



Borough Council of King's Lynn & West Norfolk



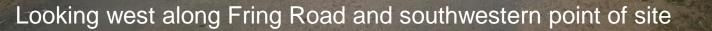


ship Ltd. © Crown copyright and database rights 2021 Ordnance Survey 0100031673

#### Slide No. 22

	Land Under Applicants	Control
1	Range Rings (at 1km ir	ntervals)
	2km Detailed Study Are	ea
•	Photoviewpoint Locatio	on
	ty	
	Zone of Secondary Vis	bility
Public Rights	of Way, Cycleways and	Access Land
	Footpath	
	Bridleway	
	Byway	
*******	National Cycle Routes	(Sustrans)
•••••	Peddar's Way and Norf National Trail	olk Coast Path
	CRoW act 2000 Acces	s Layer
Roads		
	A Road	
	B Road	
	Other	
Residential P	roperties	
00000	Glover's Farm Adjacent to Hill Plantat Red Barn Farm Red Barn Farm Cottag Inmere Farm	
Screening Co	onsiderations	
	Woodland (National Fo	rest Inventory)
1111111	Local Ridgelines Limiti	ng Visibility
Cumulative S	lites	
	Existing: Snettisham So	olar Farm
client		
Regener8 F	Power Ltd	
project title		
Sedgeford I	Hall Solar Farm	
drawing title		
Figure 4.6:	Findings of EDP's Vis	ual Appraisal
date drawing numbe scale	27 OCTOBER 2021 edp6676_d002c 1:40,000 @ A3	drawn by GY checked TR QA RB
ed	p the enviro dimension	nmental n partnership

Registered office: 01285 740427 - www.edp-uk.co.uk - info@edp-uk.co.uk



Slide No. 23

22/00704/FM

### Slide No. 24

View from Fring Road looking north across southern field (foreground) and northern field (background)

10

Slide No. 25

Looking northeast along Fring Road from southwestern point of site

Slide No. 26

Looking northeast along Fring Road site to left

Slide

Looking southwest along Fring Road site to right

04/FIVI

Slide No. 28

Looking northeast from Fring Road showing reservoir

Slide No. 29

Looking northwest from Fring Road showing reservoir



Looking east along Fring Road site to left

A Charles and a second second second

Slide No. 31

Looking west along Fring Road site to right

Slide No. 32

View from southeast corner of the site



Approximate extent of Site partially obscured by landform, to the east, and beyond site boundary vegetation elsewhere

Mast on northern Site boundary

#### Slide No. 33

edp	the environmental dimension partnership
-----	--

Registered office: 01285 740427 www.edp-uk.co.uk info@edp-uk.co.uk

Grid Coordinates: 572454, 336402 Date and Time: 12/03/2021 @ 10:19 Planar Projection: Visualisation Type: 1

Horizontal Field of View:	39.6°	
Height of Camera:	1.6m	
Make, Model, Sensor:	Canon 5D MK3, FFS	
Enlargement Factor:	100% @ A3	

Direction of View: \$ date Distance: 1.6km drawing n drawn by 80D: 57m checked QA Focal Length: 50mm

08 NOVEMBER 2021 edp6676\_d019b GY TR RB

Regener8 Power Ltd client project title Sedgeford Hall Solar Farm drawing title Figure 4.10: Photomontage EDP 2 - Existing

© The Environmental Dimension Partnership Ltd.



100	1.1			Grid Coordination	572464, 336403	Revisores Field of York	39.6*	Dissistion of View			OS NOVEMBER 2021	alient	Regener8 Power Ltd
eo	O	dimension pathership	Registered office: 01285 748427 www.adp-ok.cn.ak Info/Polg-ok.cn.ak	Date and Time: Popertion;		Height of Carnetic Make, Model, Service		Distance: x000	1.0km Silve	diawing number	odpes76_d015b QN	project title	Sedgeford Hall Solar Farm
	-		moverp on zecan	Visualization Type:		Enlargement Pactors	100% @ A3	Figure Longth:		QA .	100	drawing title	Figure 4.10: Photomontage EDP 2 - Year 1



itse environmental demension patheeship

Registered office: 01285 748427 www.intp-uit.ce.ak telePolip-uit.ce.ak

Gett Doortmates: \$72464, 336402 Projection; Planer Valuetorion Type: 1

Horsental Field of Vew: 29.6\* Data and Time: 12/03/2021 0 10:19 Height of Camera: 1.6m Make, Montel, Service: Casses 50 MR3, FFS 1001 Entargement Factor: 109% @ A3

Direction of View S 1211 Datance 1.6km Sile. shooked Parel Longth: 50mm

OR NOVEMBER 2021 drawing number adp#675\_0039b TR. 100

islant. RegenerS Power Ltd project the Sedgefard Hall Salar Farm drowing title Figure 4.10: Photomontage EDP 2 - Year 15



COP Security	The Branchistory of Branchistory of Branchistory
	Annual of the second se
E Annual (c. A. Annual M. Annual M	20 10 Control Type CAL Parameters and a stategy



#### 22/00704/FM



					the second se
COP STATES AND ADDRESS OF ADDRESS	Ander Ste         1           Andrew Methy         1	þ	in the second	A Second	





-	le monte	101110000 Albert Albert	10000011441100.EE	(index)		100	No. of Concession, Name	1041	Present Present (18
e	D manual manada	Antiparter Alexandra Antiparter Antiparter Antiparter Antiparter Antiparter A	new Party and State			dame in			In spin work of later from
	-	- management of the state	Instruction declara	ARE - Income				10000	Name Late Protocology 204 (b. Ved. 24





		rists Regimeli francist
VV DESCRIPTION OF THE DESCRIPTIO	1	managers Tape 1.42 Proceeding SP 7 Survey





10         0.00000000000000000000000000000000000	





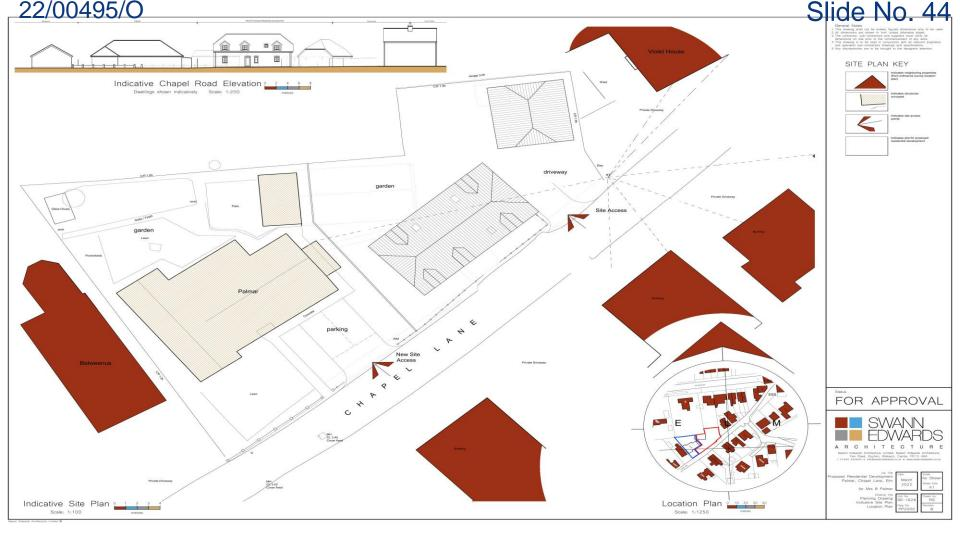
edo	a company of internal MSAMA Annaharity M' paint/da M			ricci Reginal Para Ltd	
200	data Aller Maria         Vision         Maria         Maria <thmaria< th=""> <th maria<="" th="">         Maria</th></thmaria<>	Maria	1000		and the second s
	hannes i harter Mille house Mar		A	control in the california and the second sec	

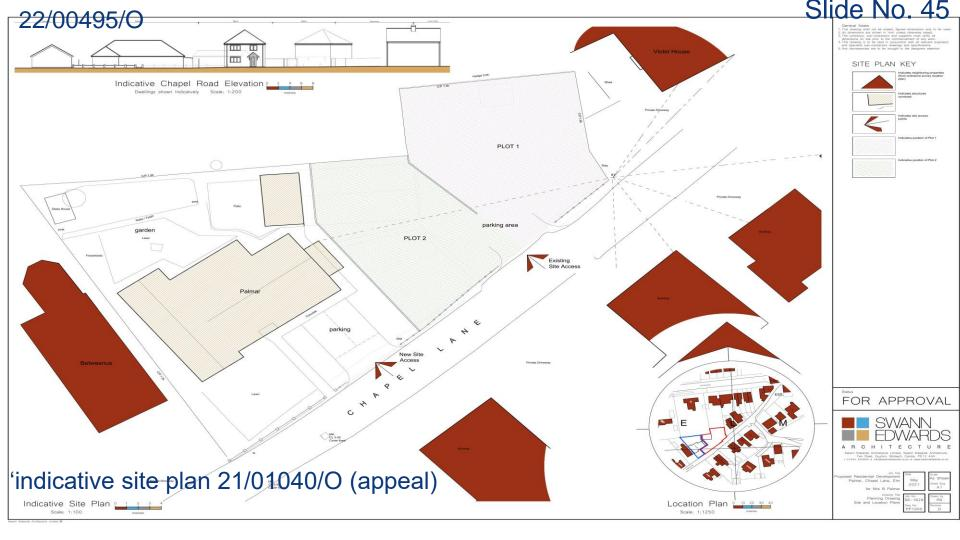














Slide No. 47 22/00495/0 144 1 Violet House to east of site

#### 22/00495/O

Borough Council of King's Lynn & West Norfolk

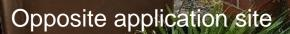












22/00495/0





22/00495/0

Slide No. 55

1 4. 2. 84



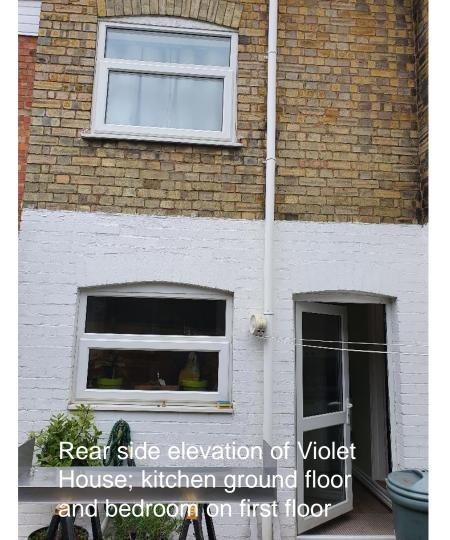




Violet House, bedroom window on first floor, dining room on ground floor to left of porch/door


#### 22/00495/0

Borough Council of King's Lynn & West Norfolk



#### 22/00495/O

Borough Council of King's Lynn & West Norfolk







# 

6 Kenwood Roc Norfolk, PE31 7		angs qyra
Subject: Proposed New Proposed Site P		
<sup>Dote:</sup> June 2022	Scale: 1:200 @A2	
20248	Drawing No.: 03	Revision:



Ground Floor Plan 1:50





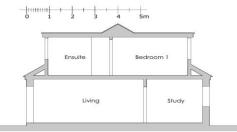
First Floor Plan 1:50



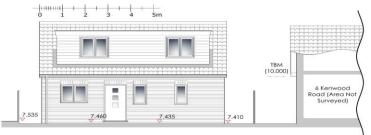


Bath Landing Dining Kitchen Hall

Section A-A 1:50



Section B-B 1:50



Site Section 1:50





South East Elevation 1:100



North East Elevation 1:100



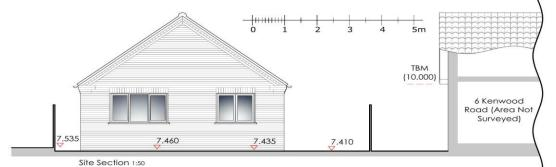
North West Elevation 1:100

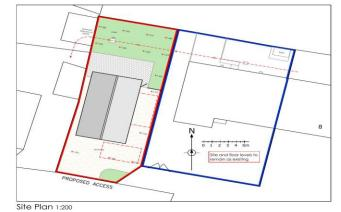
28/05/21 Amendments made in accordance with client request



#### **Amended Plans**

### Slide No. 64


















Revision: Date:	Description:
Project: 6 Kenwood Norfolk, F	
Subject:	
Proposed	New Dwelling Plans, Elevations, Section & Site
Date:	Scole:
April 2022	

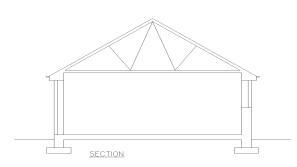
02

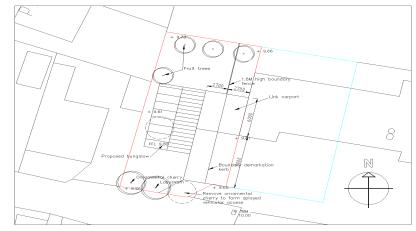
E

20248

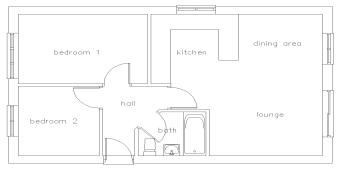
#### 13/00732/O - approval

## Slide No. 65





BLOCK PLAN 1:200



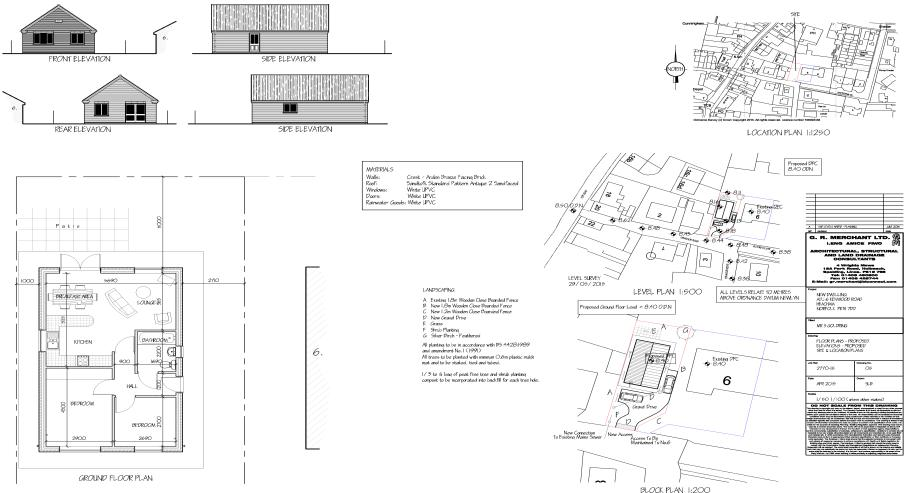
POSSIBLE LAYOUT 1:50



LOCATION pLAN 1:1250



#### 15/00830/F- approval



Slide No. 67 21/01610/F POST North of the site (front view)



P

Slide No. 69

perty positioned to the south of the entrance of Kenwood Road

HUIT-

Property positioned to the north of the entrance of Kenwood Road

a star

M


de No. 70



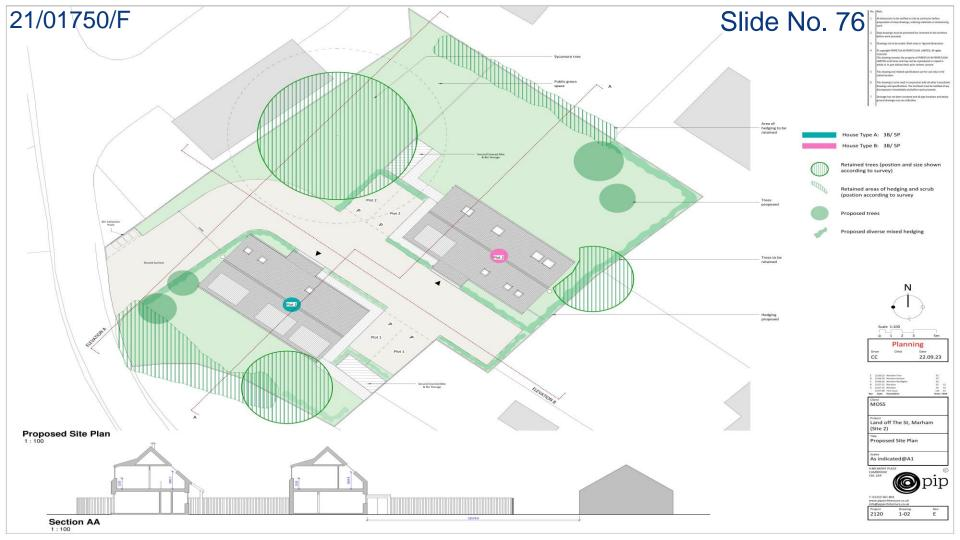




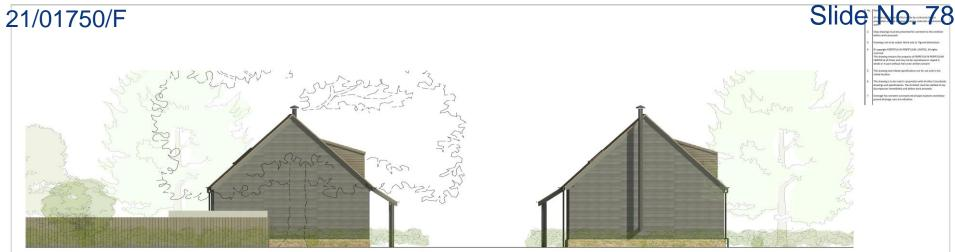
















Street Elevation B





Roof Plan 1:50



0 500 1000 1500 2500mm

Drwn	Chkd	Date
CC		22.09.20







UNITED as all inners and may not be reproduced or capital in while or is part without their prior written concert 5 This drawing and related specifications are for use only in the stand-location.

drawings and specifications. The Architect must be notified of any discrepancies immediately and before work proceeds. 7 Projekte by not been screwed and of roles involves and balance

 Area Schodule (GIA)

 techning graps and area under 1.5m

 Level
 Area

 00
 75 m²

 01
 60 m²

 1.35 m²

#### Slide No. 80



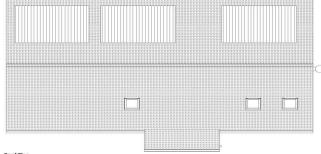
de or is part without their prior writtes consent s drawing and related specifications are for use only in the

16 This drawing is to be read in conjunction with all other Consultants drawings and specifications. The Architect must be notified of any discrepancies immediately and before work proceeds

7 Drainage has not been surveyed and all pipe locations and below ground drainage runs are indicative







Roof Plan

(),

Scale 1.50 0 500 1000 1500 2500mm

Planning		
Drwn	Chkd	Date
CC		22.09.20



андиант РАСС Са 1 жа Са 1 жа











View from access road looking northwest

Slide No. 84

21/01750/F



Slide No. 86

Stood on application site looking southeast

Stood on neighbouring site looking west across site.

21/01750/F

Stood on neighbouring site looking south to rear of dwellings on The Street.

21/01750/F

Slide No. 88



Neighbouring dwelling to the east, The Gables



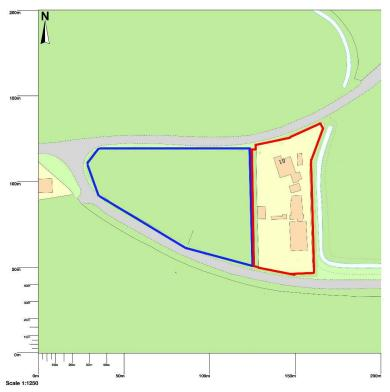






Slide No. 91

81 Market Lane, Terrington St. Clement, King'S Lynn, PE34 4HR





Map area bounded by: 552925,318654 553125,318854. Produced on 16 June 2022 from the OS National Geographic Database. Reproduction in whole or part is prohibited without the prior permission of Ordnance Survey. © Grown copyright 2022. Supplied by UKPlanningMaps.com a licensed OS partner (100054135). Unique plan reference: pdb/uk/812766/1098678





Slide No. 92

81 Market Lane, Terrington St. Clement, King'S Lynn, PE34 4HR

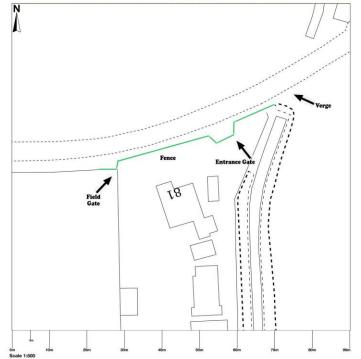




Map area bounded by: 553005,318700 553095,318790. Produced on 16 June 2022 from the OS National Geographic Database. Reproduction in whole or part is prohibited without the prior permission of Ordnance Survey. © Crown copyright 2022. Supplied by UKPlanningMaps.com a licensed OS partner (1000/4135). Junique plan reference: 1907/uK812862/109813

### Slide No. 93

81 Market Lane King's Lynn and West Norfolk Planning Fence Location Scale 1:500

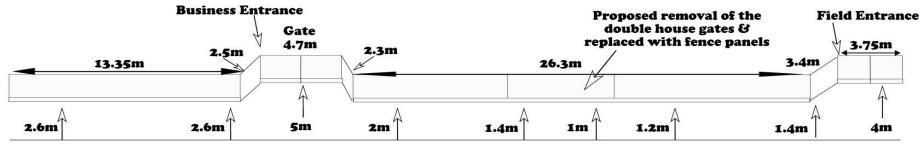




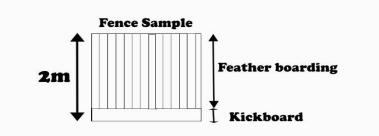
22/01044/F

— Fence Line

#### 22/01044/F Westfield Gardens, 81 Market Lane, Terrington St Clement. Front Aspect



**Distances from Verge** 

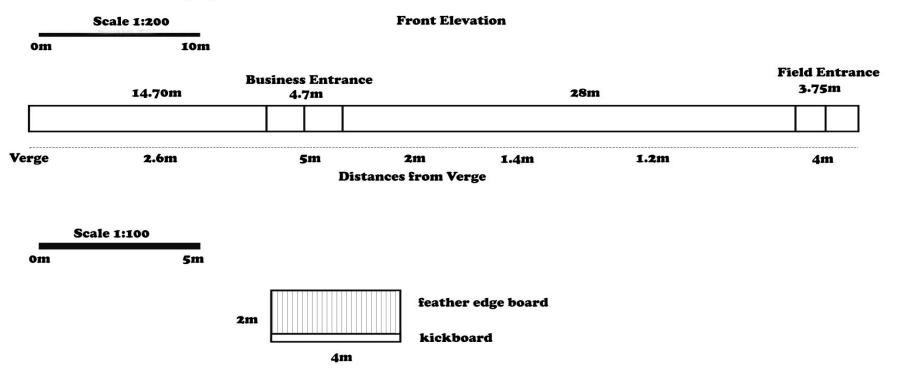


Scale 1:100

West Norfolk and King's Lynn Planning Permission

Scale 1:200

#### Westfield Gardens, 81 Market Lane PE34 4HR Front Aspect 22/01044/F West Norfolk & Kings Lynn



Slide No. 96

Approaching the site from the north (from A17)







Slide No. 100

Fencing and gates

Fencing and gates

81

22/01044/F

Application site from the south approaching the A17

22/01044/F

# **Speakers Slide**



6333

Slide No. 104

-









# END OF PRESENTATION

